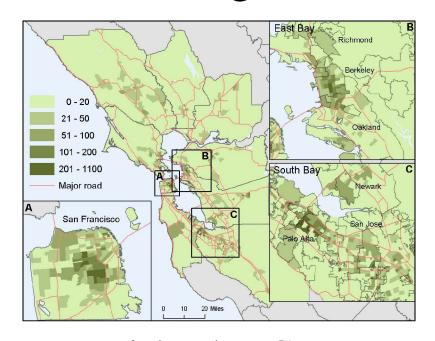
Introducing GIS and Spatial Analysis into the Planning Curriculum



Richard LeGates
ACSP Conference
Kansas City 2005

- Who we are
- What we will do today
 - Panel
 - Lab session
- GIS Curriculum development projects
- GIS books
- ESRI virtual campus materials



Who we are

- What we will do today
 - Panel
 - Lab session
- Spatially integrated social science
- GIS Curriculum development projects
- GIS books
- ESRI Virtual campus materials

Who we are

Richard LeGates

- Professor of Urban Studies, SFSU
- PI, NSF Space, Culture, and Urban Policy grant
- PI, CSISS SPACE SFSU Summer workshop, 2005
- Author, *Think Globally*, *Act Regionally* (ESRI Press 2005)

Ayse Pamuk

- Associate Professor of Urban Studies, SFSU
- Co-PI, NSF Space, Culture, and Urban Policy grant
- Instructor, CSISS SPACE SFSU Summer workshop, 2005
- Author, *Planning Global Cities* (ESRI Press 2006)

• Stuart Sweeny

- Associate professor of Geography, U.C. Santa Barbara
- PI, CSISS SPACE UCSB Summer workshop, 2005

• Brian Parr

- Workbook director, ESRI Virtual campus
- Co-author *The Digital City* (ESRI Press 2005)

Who we are



What we will do today

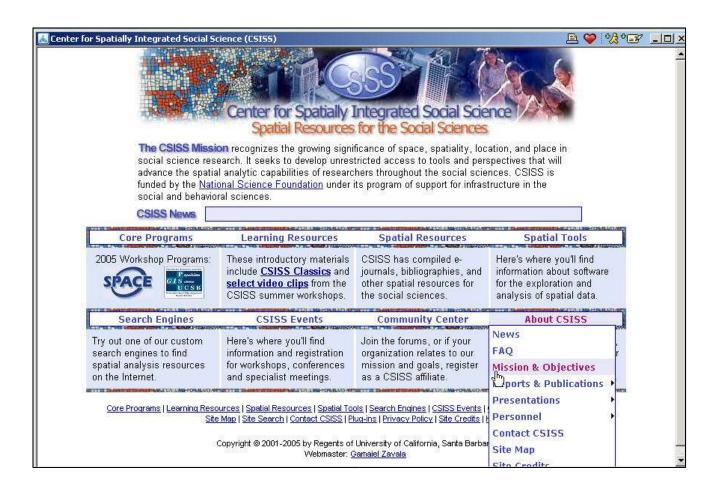
- Panel
- Lab session
- GIS Curriculum development projects
- GIS books
- ESRI Virtual campus materials

What we will do today

- Panel 2:00 3:30
 - 10 minute intro (LeGates | Sweeney)
 - -10-15 minutes presentations
 - Panel discussion
 - Q & A
- Lab 3:30 5:30 and 7:30 8:30 Friday AM
 - Try out/view instructional modules (LeGates, Pamuk, Paar)
 - Try out public domain spatial analysis software GeoDa, Flow Mapper (Sweeney)

- Who we are
- What we will do today
 - Panel
 - Lab session
- GIS Curriculum development projects
 - GIS books
 - ESRI Virtual campus materials

CSISS/SPACE (U.C. Santa Barbara)



Space, Culture, and Urban Policy

(San Francisco State University)




NITLE

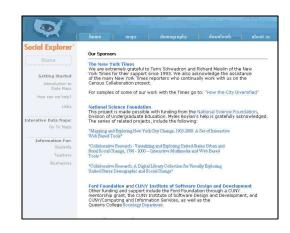


Other GIS Curriculum Development Projects


AEGIS Project Eric Fournier Samford University



Social Explorer Andrew Beveridge, NYU



Saguaro Project xxx, University of Arizona





- Who we are
- What we will do today
 - Panel
 - Lab session
- Spatially integrated social science
- GIS Curriculum development projects




• ESRI Virtual campus materials


Tutorials for learning ArcGIS Operations






Textbooks for learning GIS concepts








- Who we are
- What we will do today
 - Panel
 - Lab session
- Spatially integrated social science
- GIS Curriculum development projects
- GIS books



ESRI Virtual Campus



Thank you!

